

REDI Arkansas Manufacturing Center

This project has been reviewed and certified by Boyette Strategic Advisors.

Table of Contents

General Information	3
Site Characteristics	.6
Cost Estimates and Timing	.13
Additional Information: Zoning/Utilities	.21
Tax information	.25
Community Info	38

General Information

General Information

Site Name	REDI Arkansas Manufacturing Center			
Site Address	Intersection of Interstate 30 and US Highway 67			
Owner Contact Name	City of Texarkana Public Facilities Board			
Economic Development Organization Contact Information	Rob Sitterley 6002 Summerfield Drive Suite A Texarkana, TX 75503 903-824-1792			
	rob.sitterley@ar-txredi.com			
Site Size	1,350 acres REDI is looking to gift this site to a single user or subdivide free to qualifying projects.			
Site Control Document	Owned by City of Texarkana Public Facilities Board			
Site Control Document	City of Texarkana Public Facilities Board in partnership with the City of Texarkana, AR and Miller County, AR purchased the tract for \$4,100,000. The property is 1,350 acres in size and is located at the intersection of Interstate 30 and US Highway 67 in Miller County, AR. The land is also fronted by Union Pacific Rail and has an abundant amount of natural gas and electricity all onsite.			
Aprial Cita Lagation	Included			
Aerial Site Location Map	Included.			

Site Characteristics

Site Characteristics

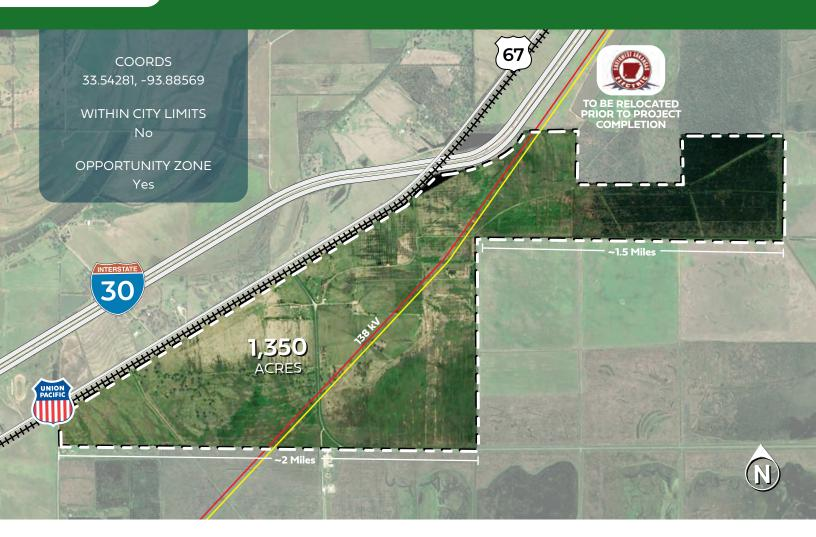
Acreage	1,350 gross acres
Dimensions	12,450 feet by 7,300 feet by 10, 716 feet (large triangle) 33.54281, -93.88569
Previous Use	Agricultural land for its entire existence.
Fire Rating	2
Distance to Fire Station	10 miles
Distance to Nearest Interstate <i>and</i> 4-lane Highway <i>and</i> Access Points	Adjacent to both Interstate 30 and US Highway 67.
Road Frontage, Type and Weight Capacities	Yes – US Highway 67 with some frontage to Interstate 30 with weight capacities of 80,000 lbs.
Distance to Nearest Rail	Union Pacific Rail frontage of approximately 2.01 miles on site.
Distance to Nearest Commercial Airport	7.8 miles to Texarkana Regional Airport – Webb Field.
Distance to Nearest Port Facility	100 miles to the Port of Caddo-Bossier
Distance From Retail or Central Business District	12 miles to City of Texarkana Business District
Site Type	Industrial Park
Site Survey	ALTA survey performed in December of 2020



REDI Arkansas Manufacturing Center

MILLER COUNTY, ARKANSAS







LOCATION

County: Miller City: Unincorporated

Distance to a city 50,000 or more population: Name of City:

12 miles (19.3 km) **Texarkana**



Total Acres: Topography/Slope: Zoning Classification: Sale Price Per Acre: Sub-dividable:

1,350 Gently Sloping (<3%) No Zoning FREE for Qualifying Projects Yes

Supplier: **Southwest Arkansas Electric Coop.** Distance to 3-Phase Power: **On-Site**

NATURAL GAS

Supplier: **CenterPoint Energy/Kinder Morgan** Distance to Main: **On-Site** Diameter of Main: **10 inches**

Water

Supplier: **Texarkana Water Utilities** Distance to Main: **.4 miles (.64 km)** Diameter of Main: **10 inches**

🗄 Waste Treatment

Supplier: **Texarkana Water Utilities** Distance to Main: **.4 miles (.64 km)** Diameter of Main: **8 inches**

PAGE 8



REDI Arkansas Manufacturing Center

MILLER COUNTY, ARKANSAS



DEMOGRAPHICS (Source: JobsEQ, 2020 Q3)

TRANSPORTATION

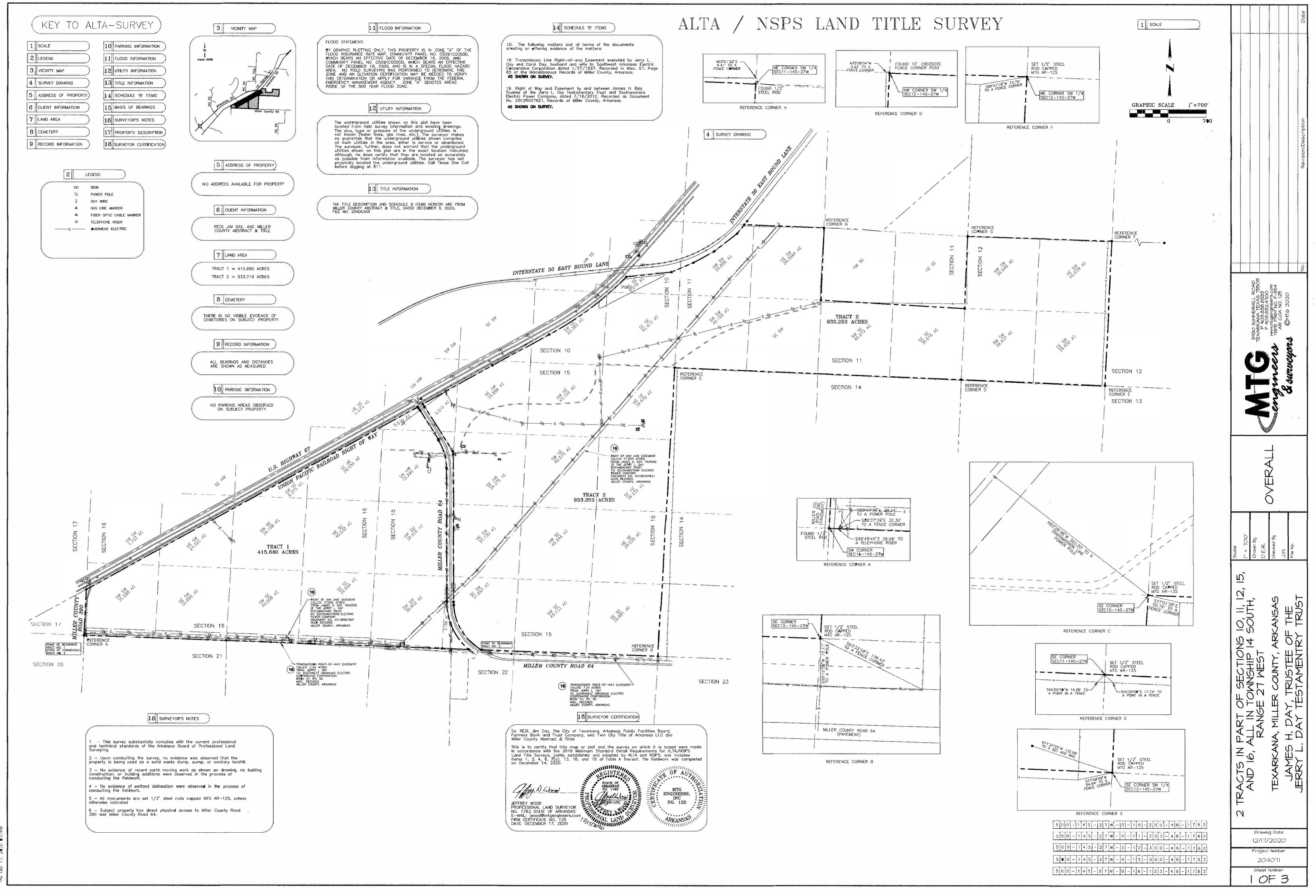
		(Source, Sousi	. Q. 2020 Q.J)
Nearest Highway:	US-Hwy 67	Texarkana, AR-TX, MSA	
	Adjacent	Population:	150,034
Highway #2:	US-Hwy 71	Texarkana	
	6.4 mile (10.3 km)	Workforce Size:	64,262
Highway #3:	US-Hwy 82	Prime-Age (25-54)	
inginiay no.	9.6 mile (15.4 km)	Workforce Size:	41,714
Highway #4:	US-Hwy 59	Average Annual Salary:	\$41,783
riigiiway #4.	13.2 mile (21.2km)	Unemployment Rate:	6.9%
		Cost of Living:	86.3
Nearest Interstate:	I-30		<pre></pre>
	Adjacent	45-Minute Drive-Time from Texarkana	
Interstate #2:	I-49	Population:	682,939
	6.4 miles (10.3 km)	45-minute drive-time Workforce Size:	70/ 710
Interstate #3:	I-369	Prime-Age (25-54)	304,310
	13.2 miles (21.2 km)	Workforce Size:	196,327
Nearest	Texarkana Regional-	Average Annual Salary:	\$45,284
Commercial	Webb Field (TXK)	Unemployment Rate:	7.6%
Airport:	7.8 miles (12.5 km)	Cost of Living:	88.7
Airport #2:	Clinton National Airport (LIT)	2002 01 <u>2</u> g.	
	137 miles (220 km)	•	
Airport #3:	Dallas/Fort Worth		BUTION
	International Airport (DFW)		
	207 miles (333 km)	Shreveport:	82 miles (131 km)
Nearest Port:	The Port Caddo-Bossier	Little Rock:	136 miles (219 km)
Neurest Port.	100 miles (161 km)	Dallas:	187 miles (301 km)
Negrost Daily	Union Pacific Railroad	Fort Worth:	219 miles (352 km)
Nearest Rail:		Memphis:	270 miles (435 km)
	Adjacent	Houston:	300 miles 483 km)
Rail #2:	Texas Northeastern Railroad	Oklahoma City:	300 miles (483 km)
	8 miles (12.9 km)	Baton Rouge:	319 miles (513 km)
Rail #3:	Kansas City Southern	-	
	8.5 miles (13.7 km)		



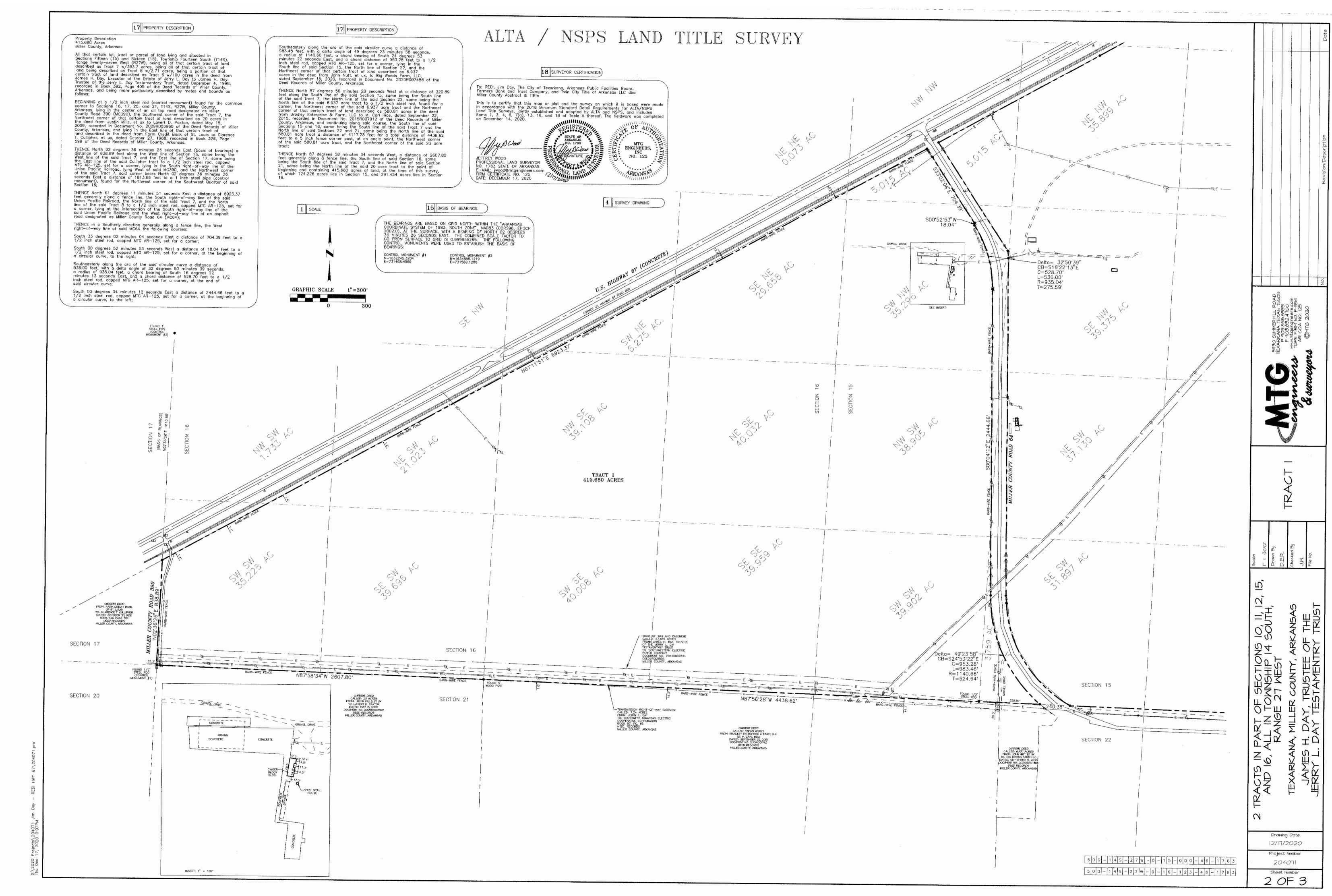
ROB SITTERLEY PRESIDENT & CEO

AR-TX REDI 903.824.1792 rob.sitterley@ar-txredilcom **AR-TXREDI.com**





an pinter i an his hinter annotati



n na vara avantska ta stadju var

